
ED-HTB3

d6 Primrose Hill: the summit



View Definition

Authority

Mayor of London

Policy Document

London View Management Framework [March 2012]

Location Reference

4A.1


Camera Location

National Grid Reference 527657.3E 183893.0N Camera height 68.29m AOD Looking at The Central Cluster Bearing 122.1°, distance 6.3km

Photography Details



d6 Primrose Hill: the summit



View Definition

Authority

Mayor of London

Policy Document

London View Management Framework [March 2012]

Location Reference

4A.1


Camera Location

National Grid Reference 527657.3E 183893.0N Camera height 68.29m AOD Looking at The Central Cluster Bearing 122.1°, distance 6.3km

Photography Details



d6 Primrose Hill: the summit



View Definition

Authority

Mayor of London

Policy Document

London View Management Framework [March 2012]

Location Reference

4A.1


Camera Location

National Grid Reference 527657.3E 183893.0N Camera height 68.29m AOD Looking at The Central Cluster Bearing 122.1°, distance 6.3km

Photography Details



d6 Primrose Hill: the summit



View Definition

Authority

Mayor of London

Policy Document

London View Management Framework [March 2012]

Location Reference

4A.1

Camera Location

National Grid Reference 527657.3E 183893.0N Camera height 68.29m AOD Looking at The Central Cluster Bearing 122.1°, distance 6.3km

Photography Details





View Definition

Authority

Mayor of London

Policy Document

London View Management Framework [March 2012]

Location Reference

5A.2

Camera Location

National Grid Reference 538936.1E 177334.5N

Camera height 48.80m AOD

Looking at The Central Cluster

Bearing 298.9°, distance 6.8km

Photography Details

Height of camera 1.60m above ground
Date of photograph 29/07/2022
Time of photograph 14:10
Canon EOS 5D Mark IV DSLR
Lens 70mm



m:llerhare



View Definition

Authority

Mayor of London

Policy Document

London View Management Framework [March 2012]

Location Reference

5A.2

Camera Location

National Grid Reference 538936.1E 177334.5N


Camera height 48.80m AOD

Looking at The Central Cluster

Bearing 298.9°, distance 6.8km

Photography Details





View Definition

Authority

Mayor of London

Policy Document

London View Management Framework [March 2012]

Location Reference

5A.2

Camera Location

National Grid Reference 538936.1E 177334.5N

Camera height 48.80m AOD

Looking at The Central Cluster

Bearing 298.9°, distance 6.8km

Photography Details





View Definition

Authority

Mayor of London

Policy Document

London View Management Framework [March 2012]

Location Reference

5A.2

Camera Location

National Grid Reference 538936.1E 177334.5N


Camera height 48.80m AOD

Looking at The Central Cluster

Bearing 298.9°, distance 6.8km

Photography Details





View Definition

Authority

Mayor of London

Policy Document

London View Management Framework [March 2012]

Location Reference

10A.1

Camera Location


National Grid Reference 533665.0E 180311.4N
Camera height 14.82m AOD
Looking at The Central Cluster
Bearing 332.4°, distance 1.0km

Photography Details

Height of camera 1.60m above ground
Date of photograph 11/02/2022
Time of photograph 10:59
Canon EOS 5D Mark IV DSLR
Lens 24mm



18 City Plan 2040 Tall Buildings Policy | Volumetric testing 1: Methodology November 2023



View Definition

Authority

Mayor of London

Policy Document

London View Management Framework [March 2012]

Location Reference

10A.1

Camera Location

National Grid Reference 533665.0E 180311.4N


Camera height 14.82m AOD

Looking at The Central Cluster

Bearing 332.4°, distance 1.0km

Photography Details





View Definition

Authority

Mayor of London

Policy Document

London View Management Framework [March 2012]

Location Reference

10A.1

Camera Location

National Grid Reference 533665.0E 180311.4N


Camera height 14.82m AOD

Looking at The Central Cluster

Bearing 332.4°, distance 1.0km

Photography Details





View Definition

Authority

Mayor of London

Policy Document

London View Management Framework [March 2012]

Location Reference

10A.1

Camera Location

National Grid Reference 533665.0E 180311.4N


Camera height 14.82m AOD

Looking at The Central Cluster

Bearing 332.4°, distance 1.0km

Photography Details





View Definition

Authority

Mayor of London

Policy Document

London View Management Framework [March 2012]

Location Reference

25A.1

Camera Location

National Grid Reference 533485.7E 180201.1N

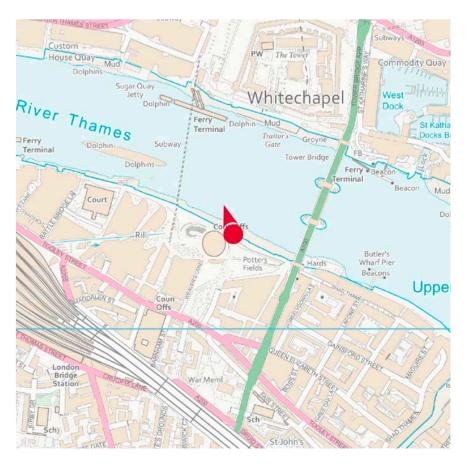
Camera height 6.18m AOD

Looking at The Central Cluster

Bearing 342.0°, distance 1.0km

Photography Details

Height of camera 1.60m above ground
Date of photograph 12/03/2020
Time of photograph 10:50
Canon EOS 5D Mark IV DSLR
Lens 24mm



22 City Plan 2040 Tall Buildings Policy | Volumetric testing 1: Methodology November 2023



View Definition

Authority

Mayor of London

Policy Document

London View Management Framework [March 2012]

Location Reference

25A.1

Camera Location

National Grid Reference 533485.7E 180201.1N

Camera height 6.18m AOD

Looking at The Central Cluster

Bearing 342.0°, distance 1.0km

Photography Details





View Definition

Authority

Mayor of London

Policy Document

London View Management Framework [March 2012]

Location Reference

25A.1

Camera Location

National Grid Reference 533485.7E 180201.1N

Camera height 6.18m AOD

Looking at The Central Cluster

Bearing 342.0°, distance 1.0km

Photography Details





View Definition

Authority

Mayor of London

Policy Document

London View Management Framework [March 2012]

Location Reference

25A.1

Camera Location

National Grid Reference 533485.7E 180201.1N

Camera height 6.18m AOD

Looking at The Central Cluster

Bearing 342.0°, distance 1.0km

Photography Details

