

ED-HTB4

View Definition

Authority

Mayor of London

Policy Document

London View Management Framework [March 2012]

Location Reference

26A.1

Camera Location

National Grid Reference 529529.4E 179798.8N

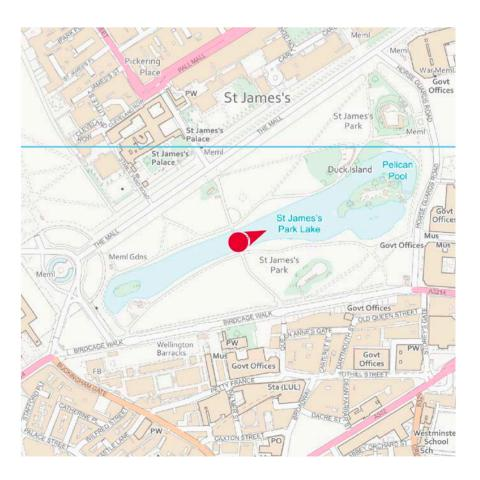
Camera height 4.70m AOD

Looking at The Central Cluster


Bearing 67.5°, distance 4.0km

Photography Details

Height of camera 1.60m above ground
Date of photograph 02/12/2021
Time of photograph 13:09
Canon EOS 5D Mark IV DSLR
Lens 50mm



Existing prospect



View Definition

Authority

Mayor of London

Policy Document

London View Management Framework [March 2012]

Location Reference

26A.1

Camera Location

National Grid Reference 529529.4E 179798.8N

Camera height 4.70m AOD

Looking at The Central Cluster

Bearing 67.5°, distance 4.0km

Photography Details

Height of camera 1.60m above ground
Date of photograph 02/12/2021
Time of photograph 13:09
Canon EOS 5D Mark IV DSLR
Lens 50mm





View Definition

Authority

Mayor of London

Policy Document

London View Management Framework [March 2012]

Location Reference

26A.1

Camera Location

National Grid Reference 529529.4E 179798.8N

Camera height 4.70m AOD

Looking at The Central Cluster

Bearing 67.5°, distance 4.0km

Photography Details

Height of camera 1.60m above ground
Date of photograph 02/12/2021
Time of photograph 13:09
Canon EOS 5D Mark IV DSLR
Lens 50mm





View Definition

Authority

Mayor of London

Policy Document

London View Management Framework [March 2012]

Location Reference

26A.1


Camera Location

National Grid Reference 529529.4E 179798.8N Camera height 4.70m AOD Looking at The Central Cluster Bearing 67.5°, distance 4.0km

Photography Details

Height of camera 1.60m above ground
Date of photograph 02/12/2021
Time of photograph 13:09
Canon EOS 5D Mark IV DSLR
Lens 50mm





View Definition

Authority

City of Westminster

Policy Document

Metropolitan Views Draft SPD [October 2007]

Location Reference

V34n

Camera Location

National Grid Reference 529525.0E 179812.3N

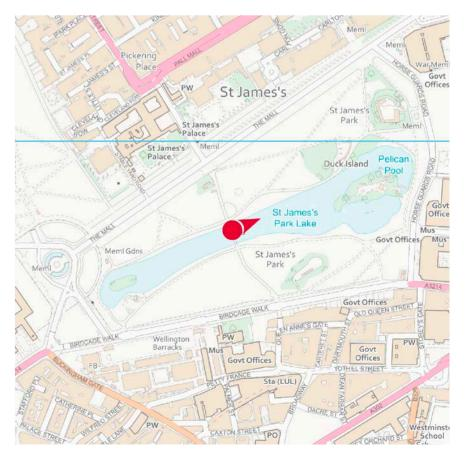
Camera height 4.70m AOD

Looking at The Central Cluster

Bearing 67.7°, distance 4.0km

Photography Details

Height of camera 1.60m above ground
Date of photograph 02/12/2021
Time of photograph 13:24
Canon EOS 5D Mark IV DSLR
Lens 50mm



30 City Plan 2040 Tall Buildings Policy | Volumetric testing 1: Methodology November 2023



View Definition

Authority

City of Westminster

Policy Document

Metropolitan Views Draft SPD [October 2007]

Location Reference

V34n

Camera Location

National Grid Reference 529525.0E 179812.3N

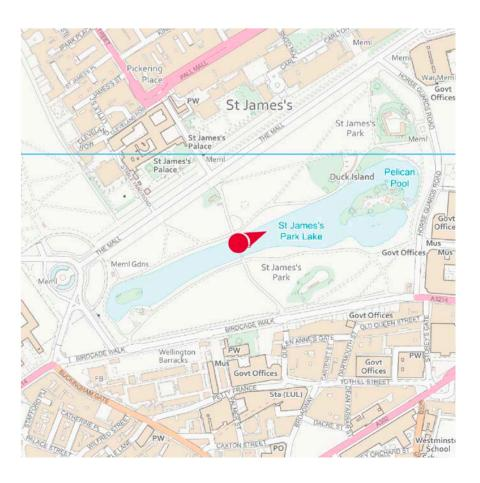
Camera height 4.70m AOD


Looking at The Central Cluster

Bearing 67.7°, distance 4.0km

Photography Details

Height of camera 1.60m above ground
Date of photograph 02/12/2021
Time of photograph 13:24
Canon EOS 5D Mark IV DSLR
Lens 50mm





View Definition

Authority

City of Westminster

Policy Document

Metropolitan Views Draft SPD [October 2007]

Location Reference

V34n

Camera Location

National Grid Reference 529525.0E 179812.3N

Camera height 4.70m AOD


Looking at The Central Cluster

Bearing 67.7°, distance 4.0km

Photography Details

Height of camera 1.60m above ground
Date of photograph 02/12/2021
Time of photograph 13:24
Canon EOS 5D Mark IV DSLR
Lens 50mm





View Definition

Authority

City of Westminster

Policy Document

Metropolitan Views Draft SPD [October 2007]

Location Reference

V34n

Camera Location

National Grid Reference 529525.0E 179812.3N

Camera height 4.70m AOD

Looking at The Central Cluster


Bearing 67.7°, distance 4.0km

Photography Details

Height of camera 1.60m above ground
Date of photograph 02/12/2021
Time of photograph 13:24
Canon EOS 5D Mark IV DSLR
Lens 50mm



c17 Waterloo Bridge: downstream - at the centre of the bridge



View Definition

Authority

Mayor of London

Policy Document

London View Management Framework [March 2012]

Location Reference

15B.2

Camera Location

National Grid Reference 530792.2E 180535.6N

Camera height 16.61m AOD

Looking at The Central Cluster

Bearing 64.5°, distance 2.6km


Photography Details

Height of camera 1.60m above ground
Date of photograph 30/01/2023
Time of photograph 14:11
Canon EOS 5D Mark IV DSLR
Lens 50mm



34 City Plan 2040 Tall Buildings Policy | Volumetric testing 1: Methodology November 2023

C17 Waterloo Bridge: downstream - at the centre of the bridge



View Definition

Authority

Mayor of London

Policy Document

London View Management Framework [March 2012]

Location Reference

15B.2

Camera Location

National Grid Reference 530792.2E 180535.6N

Camera height 16.61m AOD

Looking at The Central Cluster

Bearing 64.5°, distance 2.6km

Photography Details

Height of camera 1.60m above ground
Date of photograph 30/01/2023
Time of photograph 14:11
Canon EOS 5D Mark IV DSLR
Lens 50mm



c17 Waterloo Bridge: downstream - at the centre of the bridge



View Definition

Authority

Mayor of London

Policy Document

London View Management Framework [March 2012]

Location Reference

15B.2

Camera Location

National Grid Reference 530792.2E 180535.6N

Camera height 16.61m AOD

Looking at The Central Cluster

Bearing 64.5°, distance 2.6km

Photography Details

Height of camera 1.60m above ground
Date of photograph 30/01/2023
Time of photograph 14:11
Canon EOS 5D Mark IV DSLR
Lens 50mm



c17 Waterloo Bridge: downstream - at the centre of the bridge



View Definition

Authority

Mayor of London

Policy Document

London View Management Framework [March 2012]

Location Reference

15B.2


Camera Location

National Grid Reference 530792.2E 180535.6N
Camera height 16.61m AOD
Looking at The Central Cluster
Bearing 64.5°, distance 2.6km

Photography Details

Height of camera 1.60m above ground
Date of photograph 30/01/2023
Time of photograph 14:11
Canon EOS 5D Mark IV DSLR
Lens 50mm





View Definition

Authority

Mayor of London

Policy Document

London View Management Framework [March 2012]

Location Reference

15B.1

Camera Location


National Grid Reference 530723.6E 180651.2N
Camera height 16.44m AOD
Looking at The Central Cluster
Bearing 69.7°, distance 2.6km

Photography Details

Height of camera 1.60m above ground
Date of photograph 30/01/2023
Time of photograph 14:34
Canon EOS 5D Mark IV DSLR
Lens 50mm



38 City Plan 2040 Tall Buildings Policy | Volumetric testing 1: Methodology November 2023



View Definition

Authority

Mayor of London

Policy Document

London View Management Framework [March 2012]

Location Reference

15B.1

Camera Location

National Grid Reference 530723.6E 180651.2N

Camera height 16.44m AOD


Looking at The Central Cluster

Bearing 69.7°, distance 2.6km

Photography Details

Height of camera 1.60m above ground
Date of photograph 30/01/2023
Time of photograph 14:34
Canon EOS 5D Mark IV DSLR
Lens 50mm





View Definition

Authority

Mayor of London

Policy Document

London View Management Framework [March 2012]

Location Reference

15B.1


Camera Location

National Grid Reference 530723.6E 180651.2N
Camera height 16.44m AOD
Looking at The Central Cluster
Bearing 69.7°, distance 2.6km

Photography Details

Height of camera 1.60m above ground
Date of photograph 30/01/2023
Time of photograph 14:34
Canon EOS 5D Mark IV DSLR
Lens 50mm





View Definition

Authority

Mayor of London

Policy Document

London View Management Framework [March 2012]

Location Reference

15B.1

Camera Location

National Grid Reference 530723.6E 180651.2N
Camera height 16.44m AOD
Looking at The Central Cluster
Bearing 69.7°, distance 2.6km

Photography Details

Height of camera 1.60m above ground
Date of photograph 30/01/2023
Time of photograph 14:34
Canon EOS 5D Mark IV DSLR
Lens 50mm

